



# **About Putrajaya Holdings**







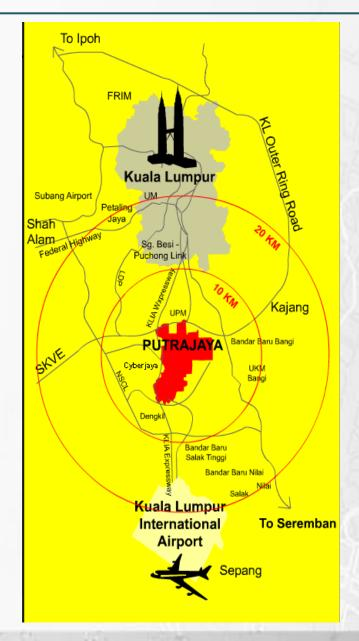
Menara PjH

- Putrajaya Holdings Sdn Bhd (PjH) is the Master Developer of Putrajaya, Malaysia's Federal Administrative Capital
- PjH was incorporated in 1995 with the responsibility to undertake the comprehensive, highly strategic 20-year Putrajaya Masterplan development

Shareholders	Shareholding %
PETRONAS through KLCC(H) Sdn Bhd	64.41
Khazanah National Berhad (Govt's investment arm)	15.59
Kumpulan Wang Amanah Negara (The National Trust Fund)	20.00



# **Location of Putrajaya**



- 25km from Kuala Lumpur, the capital city of Malaysia
- 25 km from Kuala Lumpur International Airport (KLIA)
- Situated in the southern part of Greater Klang Valley region, the fastest growing area of economic impetus in Malaysia
- Located within the Multimedia Super Corridor (MSC), a government initiated multimedia environment supported by high capacity fibreoptic backbone infrastructure





#### The tasks were;

to build a brand new city:







Rubber Estate








The latest view of Putrajaya







The latest view of Putrajaya



# THE MASTERPLAN





## Facts on Putrajaya

	Planned	Current	Next Five Years
Area	4,930 hectares	4,930 hectares	4,930 hectares
Resident Population	350,000	82,000	100,000
Working Population	500,000	70,000	150,000
Government Office	3.8 million sqm.	2.9 million sqm	0.9 million sqm
Commercial	3.4 million sqm.	0.4 million sqm	1.0 million sqm
Residential Units	65,000	27,500	24,000

Master developer : Putrajaya Holdings Sdn Bhd Local council : Putrajaya Corporation



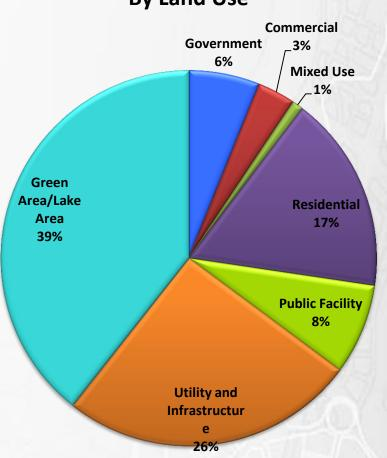


Land Use	(%)	Hectare
Government	6.1	300.6
Commercial	3.2	160.8
Mixed Use	1.0	47.3
Residential	17.0	839.5
Public Facility	7.8	384.9
Utility and Infrastructure	25.5	1,255.7
Green Area/Lake Area	37.4	1,942.2
Total	100	4931.06





#### **By Land Use**

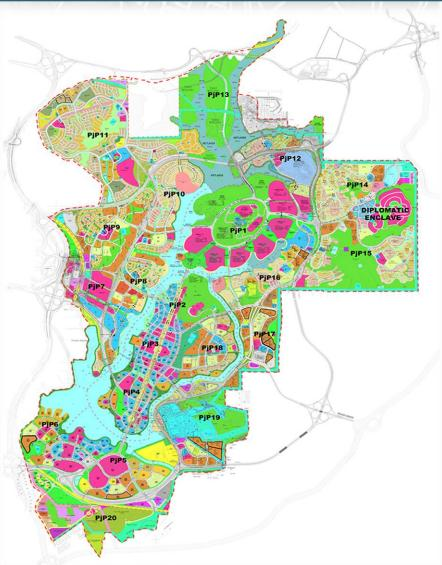


- Approximately 4 % (or 200 acres of land) was planned for commercial use (inclusive of mixed use).
- Commercial development includes office spaces, retail spaces, service apartments, shop lots, service industries, etc.





- Consist of 20 precincts
- 37 % dedicated for green and parks
- The city revolves around the 400 hectares of man made lake
- Wetlands covers an area of 197 hectares
- Total waterfront length is approximately 38 km





## Putrajaya MasterPlan

An integrated development combining Government, commercial

and residential component

PjP20

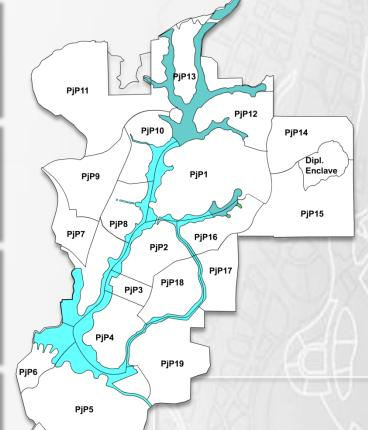
#### 20 Precincts

37.4% lands dedicated for green & parks

400 hectares of man-made lake

197 hectares of wetland area

60km of waterfront frontage

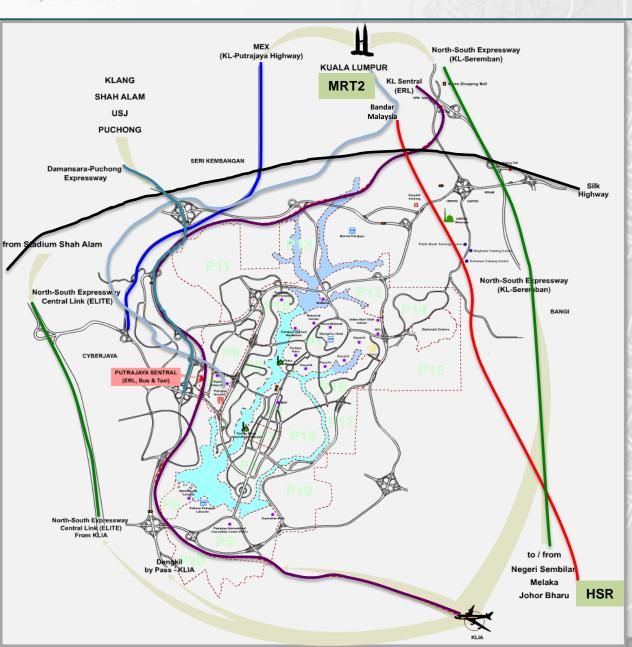


		S
Land Usage	(%)	Hectare
Government	6.1	300.6
Commercial	3.2	160.8
Mixed Use	1.0	47.3
Residential	17.0	839.5
Public Facility	7.8	384.9
Utility & Infrastructure	25.5	1,255.7
Green Area/Lake Area	37.4	1,942.2
Total	100	4,931.0

PjP19	D 89/			
	Key Target	Target in the next 5 years		
Govt. Office (mil sqm)	3.9	3.9		
Commercial (mil sqm)	4.4	1.3		
Residential Units	75,707	38,763		
Resident Population	350,000	193,815		
Working Population	500,000	200,000		



# Infrastructure: Getting Into Putrajaya



#### By ROAD

6 Major Highways

- North South Expressway (KL-Seremban)
- North South Expressway (ELITE)
- Damansara Puchong Expressway
- BESRAYA Expressway
- South Klang Valley Expressway
- Maju Expressway (MEX)

#### By RAIL

Existing

KLIA ERL Transit

**Upcoming** 

- MRT2 (SSP) 2022
- HSR 2025

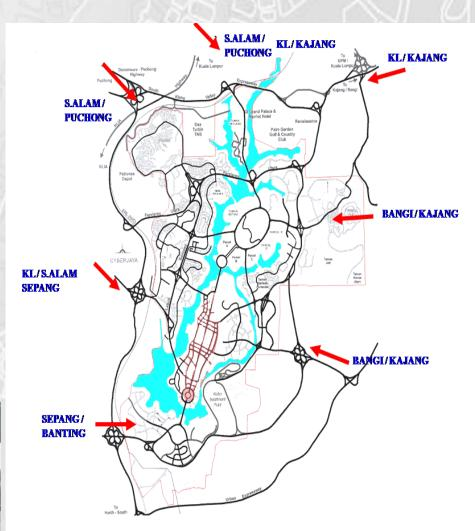


## Infrastructure: Public Transportation

- Integrated public transportation
  Nadi Putra Bus Services
  Park & Ride facility
- Excellent internal road system
  7 main ingress/egress to Putrajaya
- Future Monorail system
  - Ready infrastructure for underground monorail system to facilitate travel on the Core Island
  - Proposed stations at every 400 metre
  - Connectivity to Putrajaya Sentral









### Infrastructure

- Putrajaya is supported by high bandwidth fibre-optic backbone infrastructure
- Common Utility Tunnel (CUT) to house all utilities namely electricity, telecommunications, water, gas and chilled water
- This shall minimise :
  - Disruptions of utility services
  - Unsightly repair works that may also cause traffic congestion





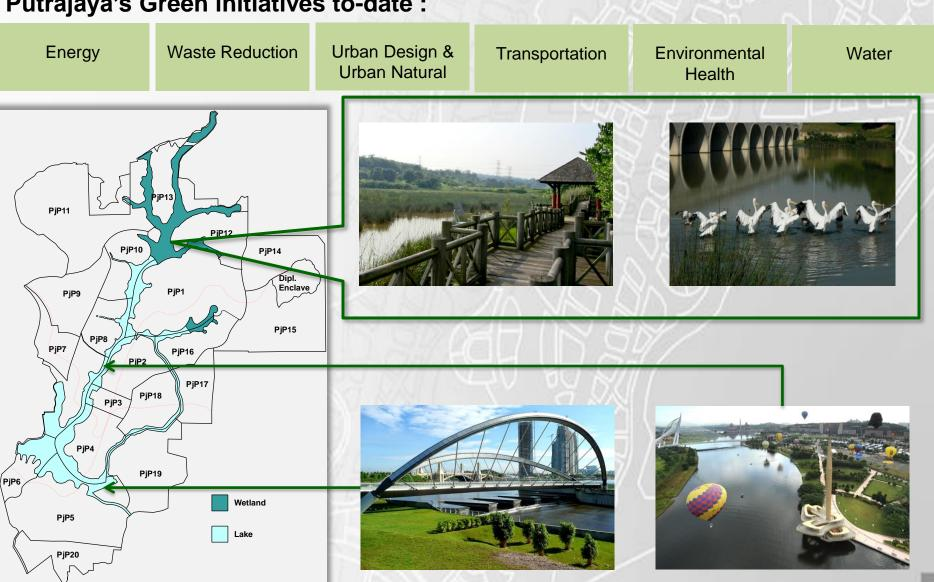




# **Green City Initiatives**

37% (1942ha) of land dedicated to Green and Lake Area

#### Putrajaya's Green initiatives to-date:





Healthcare Services

- Putrajaya offers a high standard of health care services. Hospital Putrajaya is currently being supported by 4 outpatients clinics
- National Cancer Institute commenced operation in 2013











Safety & Security

The residents of Putrajaya can rest assured of their safety and security as the Police, Marine Police and Fire Department adopt state of the art monitoring and surveillance systems.









Everly Hotel and Pullman Putrajaya are owned by PjH









Education facilities owned by PjH





International school established in 2008 at Precinct 15 to cater for expatriates and local students





- Heriot Watt University Malaysia commenced operations in a lake-side campus at Precinct 5 in September 2014
- 220,000 sq ft Gross Floor Area catering to 3000 students (at peak)



#### **Sports & Recreations**

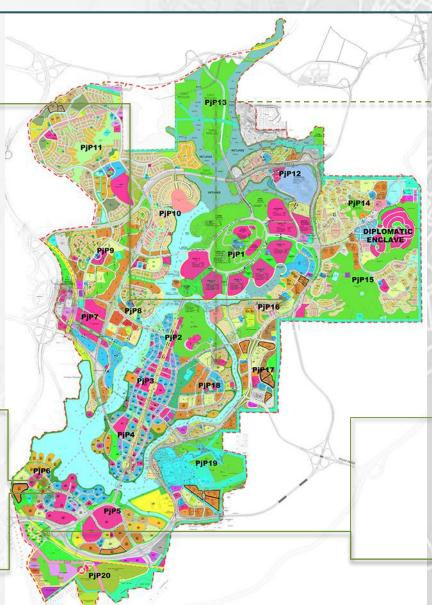






Water Sports Centre (P6)







Taman Pancarona (PjP18)



Taman Equesterian (PjP6)



Challenge Park-Climbing Gym



Challenge Park – Skate Park

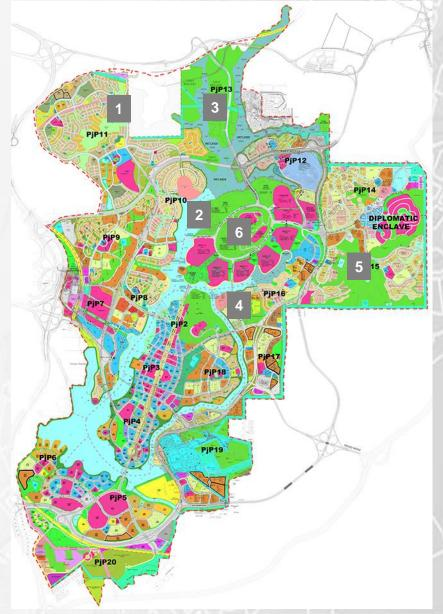



Putrajaya has in total 13 parks with different theme and attractions





Taman Wetland (PjP13)







## Putrajaya Events & Festivals















# **Putrajaya**

Health & fitness events


















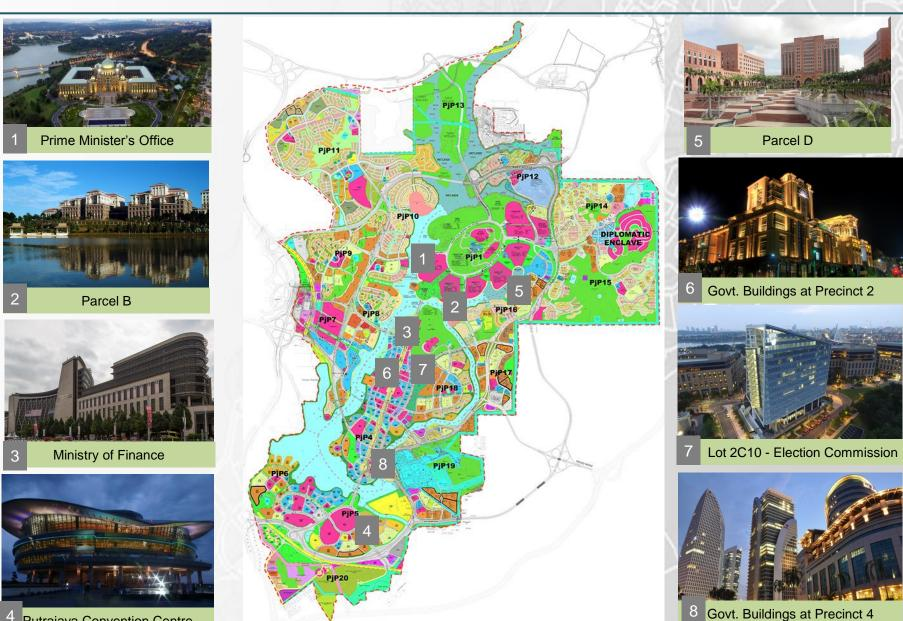




Putrajaya Convention Centre

# **Government Buildings**

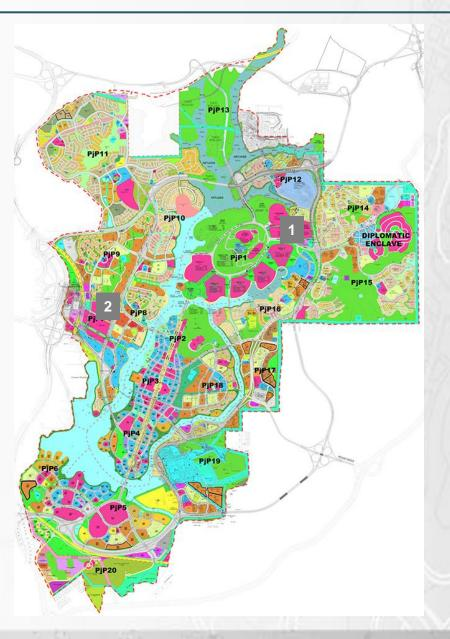
PjH has completed 86% of the planned government buildings of 3.9 mil sqm





# **Government Buildings**

**Under-construction** 





2 Lot 7G1 – Malaysia Anti Corruption Commission (PjP7)



# **Residential Development**

## **Completed/Handed Over Housing by Type**

PRECINCT	TYPE	Co	COMPLETED/HANDED OVER			
		GOVT QTRS	PUBLIC	PPA1M	TOTAL	
OVERALL	GOVT Bungalow	181			181	
GOVT	GOVT Semi-D	1,405			1,405	
QTRS	GOVT Terrace	3,486			3,486	
	GOVT Apartment	17,380			17,380	
OVERALL PUBLIC	PUBLIC Bungalow		79		79	
	PUBLIC Semi-D		665		665	
	PUBLIC Terrace		1,760		1,760	
	PUBLIC Town House		96		96	
	PUBLIC Condo/Apartment		1,225		1,225	
	PUBLIC Mixed Dev.		-		-	
	Affordable Homes		2538		2,538	
	PR1MA		560		560	
	PPA1M			1,943	1,943	
	K AN ANALYS		$\neg \land \lor \subset$			
	TOTAL	22,452	6,923	1,943	31,318	



## **Government Quarters**

Putrajaya Holdings Panorama view of Government Quarters



















Semi D



# **Government Quarters**

#### **Precinct 8**









**Terrace** 



Apartment



Semi D

#### **Precinct 9**







**Terrace** 







**Affordable Home** 



## **Public Residential**

PUTRAJAYA HOLDINGS Exclusive Lake-side Residence at Precinct 8



Fera – aerial view



Fera Type D





Yara



**Tamara** 



Sera



## **Public Residential**

PUTRAJAYA HOLDINGS Under-construction and in the pipe-line





## **Retail & Commercial**

Owned by PjH



#### Z10 (PjP1)

NFA: 133,764 sqft

Occupancy: 23%

#### Alamanda (PjP1)

NFA: 725,376 sqft

Occupancy 88%



#### Menara PjH (PjP2)

NFA: 390,974 sqft Occupancy: 51%



#### Galeria PjH (PjP3)

NFA: 442,478

sqft

Occupancy



#### Anjung (PjP1)

NFA: 27,279

sqft

Occupancy: 32%



Suasana PjH (PjP2) - Completing 3Q17

NFA: 601,444 sqft



# **Retail & Commercial**

Under-construction - Parcel Z (Plot Z1 - Z4) - Precinct 1











## **Retail & Commercial**

DINGS Under-construction -Parcel Z Plot Z5 Precinct 1, Shaftsbury Avenue @Putrajaya





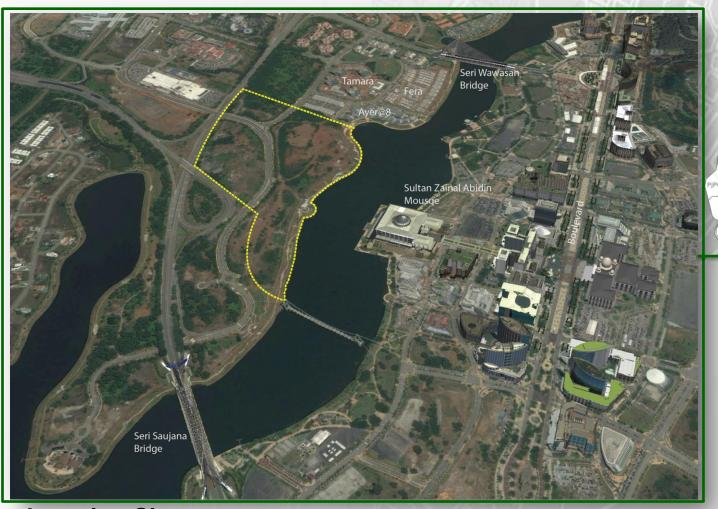




JV Project with IkHasas



# **Mixed Development, Precinct 8**





**Location Site** 

