Country Report 2003

(Based on the PCGIAP-Cadastral Template 2003)

Australia

Country/state for which the indications are valid:	Australia
Name of contact person	Prof. Ian Williamson
Affiliation, Organization:	The University of Melbourne
Function, Position:	Professor of Surveying and Land Information Head, Department of Geomatics
Address:	The University of Melbourne Victoria 3010
Email address:	ianpw@unimelb.edu.au

I. Country Report

A. Country Context

Geographical Context

Australia is the largest island continent in the world, with a total area of over 7,600,000 sq km, lying south of the Equator between the Indian and South Pacific Oceans. The population is approximately 19.5 million, with a growth rate of about 1%. The majority of the population (85%) resides in urban areas along the east and southeast coastline and fertile plains.

Much of the interior of the country is flat, barren and sparsely populated. The highest point, Mt Kosciuszko reaching 2,229m, is within an extensive mountain range running north south along the eastern seaboard. Australia also lays claim to the third largest marine jurisdiction in the world and has a coastline extending more than 36,700km.

Historical Context

Australia was colonized in 1788, although was inhabited for over 40,000 years by the indigenous Aboriginal peoples. Australia has been an independent member of the British Commonwealth since 1901 when it became a Federation of States. A referendum to change Australia's status from a Commonwealth headed by the British monarch to a republic, was defeated in 1999 and hence Queen Elizabeth II of England remains the Head of State.

Current Political and Administrative Structures

The constitution vests in the Governor-General, representing the Head of State exercised by tradition on behalf of the elected government. The Government is based on a bicameral Federal Parliament headed by an elected Prime Minister consisting of a Senate which has proportional representation among the States. The Federal Government has powers over defence, foreign affairs, trade and commerce, taxation, customs and excise duties, pensions, immigration and postal services. Other powers are left with the States, such as health, education, state transport networks, town and rural planning and land administration (cadastral system, land registration).

Historical Outline of Cadastral System

Although inhabited for over 40,000 years by the Aboriginal peoples, their land rights did not gain legal recognition until 1993 with the introduction of the Indigenous Native Titles Act.

The development of the Australian cadastral system was not influenced by the land ownership systems or patterns of the indigenous peoples. Instead from the initial colonization period of 1788 Australia began adopting the English system of deeds registration for land transfer. It was not until the mid 1850s in the colony of South Australia that Robert Torrens introduced the system of Certificate of Title to simplify land transfer, which had become expensive, complicated and inefficient. By 1874 all States of Australia had adopted the "Torrens System" of title registration. Settlement surveys were hampered by harsh terrain, unrecognizable land marks, rapid settlement and a shortage of professional surveyors leading to a sporadic approach to surveying and a lack of survey control. Cadastral maps were based on isolated surveys of Parish areas at a scale of 1inch to 20 chains, primarily for registration of private title (freehold land) and reservation of Crown land. Certificates of Title were registered at a central Land Titles Office in each State where details of mortgages, easements, covenants and leases are registered.

B. Institutional Framework

Government Organizations

As a Federation of States, Australia maintains centralized land administration offices in each State, which are almost completely computerised today. There is no prescribed organizational structure common to all states. Land administration is a state government responsibility under a range of government departments such as Environment, Planning, Information Technology or Land Administration. Embedded in these departments is a digital map of the state including the state's digital cadastral map, Land Registry and Titles Office, Crown Lands Management Office, Surveyors Board, and business units for Land Information and Resources. Combinations of these services can be found in all the States, integrated through sharing agreements and often residing in the one central metropolitan office. A consortium of all states and the Commonwealth, called the Public Sector Mapping Agencies Ltd, produces national cadastral map products.

Private Sector Involvement

Most cadastral surveys are undertaken by the private sector. Qualification of a license or registration for surveyors (depending on the state) is required to perform cadastral surveys, however other surveys such as engineering surveys do not require this. Management of the geodetic network remains primarily a government responsibility, however updating and upgrading is often outsourced to the private sector.

Professional Organization or Association

There is a strong embodiment of professional organisations in Australia of which the main one is The Institution of Surveyors, Australia (ISA) comprising of around 3,800 members. There is a Division in all States and Territories. ISA is represented in the International Federation of Surveyors (FIG). Also at a national level, surveying and mapping coordination and cooperation is provided by the Inter-governmental Committee on Surveying and Mapping (ICSM) represented by Australia's Commonwealth, State, Territory and Defence surveying and mapping agencies. The Australia New Zealand Land Infomation Council is a joint "Spatial Information Council" initiative of the Australian Government, the New Zealand Government and the governments of the States and Territories of Australia. Their role is to facilitate easy and cost effective access to spatial data and services provided through public and private sector organisations. The private sector survey industry interests are promoted and represented by the Australian Spatial Information Business Association (ASIBA). The recently formed Australian Spatial Industry Education and Research Association (ASIERA) is anticipated to fulfil the same peak body and lobby group role for the academic and research sector that ASIBA performs for the private sector.

Licensing

Surveyor's or Survey Acts and Regulations in each jurisdiction identify guidelines for licensing and registration of cadastral surveyors and the undertaking of cadastral surveys. Under the Reciprocating Surveyor's Board of Australia and New Zealand persons registered by a Board in any State of Australia or New Zealand, can apply for registration in any other State of Australia or New Zealand under a reciprocity agreement (Mutual Recognition Act 1993).

A person applying for registration must be issued with a certificate of competency in cadastral surveying which typically requires 12 to 24 months under a training agreement with another registered surveyor and in addition must pass some further professional examinations and practical exercises supervised by the Board of Surveyors. To enter training agreements persons are required to hold a degree approved by the Board of Surveyors.

Education

Surveying programs are offered at nine universities, in 6 jurisdictions of Australia, as a 4-year bachelor degree of Geomatics, Geomatics Engineering, Spatial Information or Surveying. The degrees offered, increasingly covering broader topics of spatial information, have maintained the prerequisite for entering the professional field as a registered or licensed surveyor. Current student numbers graduating annually from Australian universities is approximately 250, with about 40 graduating postgraduate students involved in surveying or related spatial research areas. About 30% of students studying at an undergraduate level are women.

C. Cadastral System

Purpose of Cadastral System

The cadastral systems in Australia were historically designed for the transfer of land ownership in a legal land market. Secondly the cadastral system supports the legal ownership of land, and defining, identifying, demarcating, measuring and mapping legal parcel boundaries. Due to the high integrity of the cadastral system it now plays a more fundamental role in broader land administration activities, as the core spatial data set in spatial data infrastructures (SDI). Through the computerisation of spatial and textual data the cadastre now serves a multipurpose role supporting many activities. These include supporting an active land market, valuation of land and land taxation, land management and planning, land development, local government and utilities management, emergency management and many other multipurpose functions.

Types of Cadastral System

Historically a parallel system of land registration developed for the mapping, surveying, management and administration of public and private lands - Crown Lands administration and Land Registry respectively. Through computerisation of all land data these two mapping systems are undergoing integration to facilitate wider land management and environmental planning. Today the aim is to delegate one government agency with the responsibility of maintaining an up-to-date cadastral map of all land parcels connected to the land registration function, with land use management and administration usually remaining with the custodians. The Australian cadastral system supports legal land parcel identification of public and private rights. Cadastral systems are not consistent across the continent, as each of the 8 jurisdictions operates and maintains their own form of cadastral system. This includes 8 variations of the Torrens system, with the titling and registration differing slightly in each jurisdiction.

Cadastral Concept

Cadastral systems in Australia are operated by the 8 state administrations and operate in such a way that land parcels are surveyed in the field while the corresponding land ownership titles

are recorded in the Land Registry. The Land Registry uniquely identifies each parcel corresponding to the title. The relationship between these two main units is usually a 1:1-relationship, i.e. each land parcel is usually related to one land ownership entry in the land registry.

The term "property" is used by the local councils and utilities, which maintain property records for their own planning and tax purposes. A property has one street address and usually one house, but can consist of one or many, normally adjacent parcels owned by the same landowner, especially in rural areas. In about 90% of the cases, however, a property consists of one parcel only. While the land ownership title is of interest to the land registry, the term property is used by the local councils and reflects their different needs. Buildings are part of the property records with records maintained by many local councils as well.

In some states, if registered land is adversely occupied for a continuous and uncontested period of at least 15 years a person may apply for adverse possession. The title can then be changed to reflect what is on the ground. In some states there is no adverse possession.

Content of Cadastral System

Australian Cadastral systems typically comprise the following components:

- Textual Component the land register identifies real property parcels, which includes all land parcels and identifies owners' rights, restrictions, and responsibilities, ownership, easements, mortgages etc.
- Spatial Component Cadastral maps show all land parcels graphically corresponding to the registered title with plan numbers and unique identifiers. These are all now digitised. Cadastral maps consist of fixed and general boundaries, about 90% and 10% respectively:
 - Fixed boundaries are those with legally surveyed measurements used to precisely identify most parcel boundaries determined by cadastral surveys such as subdivision etc.
 - General boundaries (graphical) are not survey accurate and are based on natural or man-made physical features, such as High Water Mark, or walls and buildings as found on Cluster or Strata Titles.
- Additional legal, valuation, local government, utilities and planning activities are involved in land administration, and are heavily reliant on the fundamentals of the cadastral system. In particular local government rates, land tax and stamp duty (as a result of land transfer) on land parcels is a major revenue raiser for the economy.
- Crown Lands Management have management and administrative responsibility for public state owned lands

The cadastre covers approximately 10.2 million parcels including freehold, state owned land, strata titles and a very small number of Native Title parcels. The present day cadastre is now digitised throughout the country with all jurisdictions having completed the digitisation process of all land parcels. The graphical representation of land parcels is typically known as digital cadastral databases (DCDB). The integrity of the graphical DCDBs are supported by survey plans and field notes with legal measurements or graphical measurements in a digital parcelbased data set. Both the computerised land register and DCDB in each state or territory are updated daily. Services to view and print cadastral information in most states are available via the Internet for a fee or available for purchasing through licensing agreements although the digital cadastral map is available free of charge via the Internet. A seamless cadastral database called 'Cadastral Lite' integrated from each of the jurisdictional data sets, co-ordinated on the GDA94 datum is available. See the http://www.psma.com.au/cad.html website for an example.

D. Cadastral Mapping

Cadastral Map

The current cadastral map (or DCDB) in all states and territories is usually based on a graphical representation of geometric components in electronic format. As mentioned, all jurisdictions are self-governed and have established different solutions, data models and processes for their digital cadastral data systems. An example is given of a State DCDB using the state of Victoria.

The DCDB is known as Vicmap Digital and the main cadastral data is derived from the 'Property Metadata' set. This was developed by hand digitised base maps in urban areas at scales of about 1:500 scale. The rural areas were created using conventional parcel-based lines, by compiling, plotting and then hand digitising parcel detail from Parish, Township, subdivision, and road survey plans and using overlays of orthophoto maps. Compilation was mainly undertaken at 1:2,500 in densely populated areas and 1:25,000 in the remaining rural areas. These digital cadastral maps are under the control of Land Victoria in the Department of Sustainability and Environment. Private land surveyors and many government agencies continually input cadastral detail validating and improving content regularly.

The Victorian dataset series contains data primarily representing Victoria's land parcels and properties and is used extensively in Geographic Information Systems (GIS) by the public and private sectors. The content includes parcel polygons, proposed parcels (future development), parcel identifiers, municipal council reference numbers, road centre-lines, road easements and Crown and freehold land differentiation. Each of the data features is date stamped and uniquely identified. Updates are available as whole file replacement or incremental (changes only) files with maintenance ongoing daily and incremental updates available fortnightly.

Example of a Cadastral Map

Below are two examples of the different digital cadastral databases from the Australian Capital Territory (Fig. 1) and the Victorian Digital Cadastral Map Base (Fig. 2).

The data sets vary between each state and are graphically represented with slight differences. Some show parcels, addresses, buildings, unique identifiers, street names, geographic nomenclature, dimensions, coordinates etc, while others show lesser details.

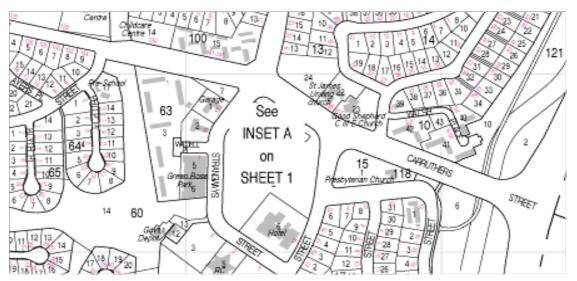


Fig. 1: Australian Capital Territory Digital Cadastral Database – survey accurate.

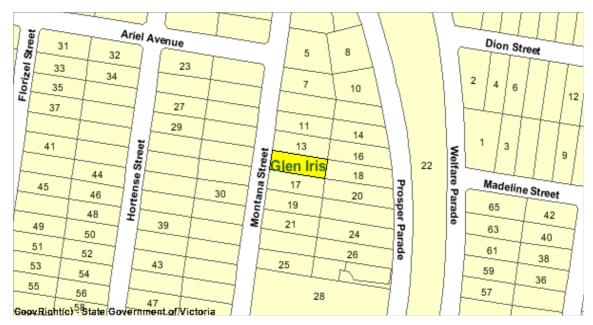


Fig. 2: Victorian Digital Cadastral Mapbase (DCMB) – graphically accurate.

Role of Cadastral Layer in SDI

The development of Spatial Data Infrastructures (SDI) has increasingly recognized the inherent role of linking land parcel components as the fundamental layer underpinning the SDI model. The data is all linked to standard parcel identifiers in the cadastral layer correlating information from each of the data sets.

Core data sets of the SDI are organised as layers which include: Geodetic Network, Cadastral Framework, Topographic Coverage, Road Network, Address System, and Geographical Nomenclature. Gradually additional data sets are being integrated as sharing, privacy and format issues are overcome. These databases include features of Soils Type, Vegetation, Minerals, Fauna Distribution, and Hydrography.

Due to the large databases and detailed information stored, the cadastral layer as a framework is also playing a major role in providing accessibility to land information from the broader perspective of land and utilities management and spatial analysis.

The DCDB and components of the SDI are also becoming increasingly significant in a wide range of social, environmental and economic activities.

E. Reform Issues

Cadastral Issues

1. Integrating freehold and State Crown Land to produce a complete cadastre:

Because the two systems historically are surveyed, registered, administered and managed separately, the integration of the two in one seamless cadastral map and title register is a major task. The vision of a complete cadastre is accepted but achieving it is difficult.

2. Online conveyancing:

Electronic and online conveyancing and registration services, such as the digital lodgement of subdivision plans and the transfer of title are major challenges. However there are concerns and risks involved with issues of privacy, identity and fraud. Online land transfers aim to take away the necessity of 'over-the-counter' dealings, reducing time and cost, however this takes away the necessity to be holding a certificate of title, which at present is the only state guaranteed proof land ownership document. Solutions to overcome this are being investigated in Australian

jurisdictions; however there is some way to go before it has the full support of national financial institutions.

3. Moving from accurate isolated surveys to a survey accurate DCDB:

Because the development of Australian cadastral surveying was 'piecemeal', created from isolated surveys, the move to adopt a full coordinated cadastral survey approach is a challenge although most jurisdictions are well on the way to achieving this goal. While all jurisdictions have achieved digital graphical cadastral maps the intention is for these to become survey accurate. This will improve the integrity and accuracy of the cadastral map layer within the SDI.

Current Initiatives

1. Access to data by the Internet and wireless communication:

Much attention is currently focussed on the dissemination of spatial information through spatial data infrastructures (SDI). SDIs have evolved out of and rely on a state's or a country's land administration system and are the key infrastructure in enabling land to be efficiently and effectively administered. The evolution of technology increasingly offers more avenues for this to occur. Internet and Wireless Application Protocol (WAP) technologies are providing a lead to accessing the complex digital environment in SDI.

2. Fully integrated spatial environment "Virtual Australia" addressing sustainable development:

In a federation of states where each jurisdiction is responsible for their own development, there are a whole range of differences such as interoperability, jurisdictional responsibility, privacy, cost recovery, custodianship and access. This inhibits the development of national large scale spatial data sets. To address this issue, a Co-operative Research Centre for Spatial Information (CRC-SI) has been established between the government, private and academic sectors to develop the concept of a Virtual Australia, uniting research and commercial innovation in spatial information. The vision is to make spatial information available and useful to all persons in the nation at any time and at any place.

References

www.anzlic.org.au www.geom.unimelb.edu.au/research/publications/IPW_publ.html www.land.vic.gov.au www.about-australia.com/states.htm

II. Questionnaire

1. Cadastral Principles

Deed or title registration

1.1 Is your cadastral system based on deeds registration or on title registration?

- □ deeds registration
- \times title registration
- □ other:

Registration of land ownership

- 1.2 By law, is registration of land ownership compulsory or optional?
 - × compulsory
 - \Box optional
 - \Box other:
- 1.3 If felt necessary, please, comment how registration works in practice, and what the legal consequences are for not registering a land ownership title:

Approach for the establishment of the cadastral records

- 1.4 Are landowners required to register their properties systematically during the initial establishment of the cadastre or is registration sporadic, i.e. triggered only by specific actions (such as for example sale) ?
 - \Box systematic
 - \Box sporadic
 - × both
 - \Box all properties are already registered
 - □ other:

smallest uniquely identified land units, often called "land parcels" (i) that are legally registered and surveyed, (ii) that are legally occupied but not registered or surveyed, and (iii) that are informally occupied without any legal title (this may include illegal occupation or squatting).

If the estimation is too difficult or complex using land parcels, you may base your estimation alternatively on the number of people occupying these forms of land parcels.

2.1 What is the **population** of your country ?

2. Cadastral Statistics

rural areas.

Population

Number and distribution of land parcels

2.3 Please, estimate the approximate total number of the smallest **uniquely identified land units**, often called "land parcels" in your country, including urban and rural areas?

2.2 Please, estimate the **population distribution** between urban and

The total number would include all freehold and state owned land, regardless of registered, non-registered or informal holding.

- 2.4 What is the approximate total number of registered strata or condominium units? This number would be in addition to the number of land parcels indicated in 2.3?
- For URBAN areas, please, estimate the distribution between the 2.5

2.6 For **RURAL areas**, please, estimate the **distribution between the** smallest uniquely identified land units, often called "land parcels" (i) that are legally registered and surveyed, (ii) that are legally occupied but not registered or surveyed, and (iii) that are informally occupied without any legal title (this may include illegal occupation or squatting).

If the estimation is too difficult or complex using land parcels, you may base your estimation alternatively on the number of people occupying these forms of land parcels.

40 5	
19.5	million

urban:	85 %	
rural:	15 %	
total:	100 %	

10.2 million

750,000


e	legally registered and surveyed:
	99 %
	legally occupied, but not registered or surveyed:
	1 %
	informally occupied without legal title:
	0 %
	total:100 %
e	legally registered and

surveyed: ...99... % legally occupied, but not registered or surveyed: ...1... % informally occupied without legal title: ...0... % ...100... % total:

Number of professionals

Please estimate the total number of *academic professionals* that are active within the cadastral system and the proportion of the time that they actually commit for cadastral matters (as opposed to work outside of the cadastral system) ?

- 2.7 Total number of **professional land surveyors**, such as licensed surveyors active within the cadastral system:
- 2.8 Proportion of the time that these land surveyors commit for cadastral matters:
- 2.9 Total number of **lawyers/solicitors** or equivalent active within the cadastral system or land market:
- 2.10 Proportion of time that these lawyers/solicitors commit for cadastral matters or land market:



3,500

Remarks and Comments

Please, identify the best aspect of this questionnaire ?

Simple and short answers, boxes to tick and direct questions make it less time consuming and easy to fill in.

Please, suggest the area in the questionnaire that could be improved?

Some questions are difficult to answer due to the lack of statistics but I accept that the best guess is better than no data.